

Journal of Experimental Agriculture International

Volume 46, Issue 7, Page 284-291, 2024; Article no.JEAI.117795 ISSN: 2457-0591 (Past name: American Journal of Experimental Agriculture, Past ISSN: 2231-0606)

# In-Situ Measurement of Unsaturated Hydraulic Conductivity Function by Point Source Field Dripper Method Using Newly Developed Micro Irrigation Simulator for wheat Field

Mohd Tabish <sup>a++\*</sup>, A.K. Bajpai <sup>a#</sup>, Chhedi Lal Verma <sup>b†</sup>, S.K. Pyasi <sup>a#</sup>, R.B. Singh <sup>a#</sup> and G.D. Deshmukh <sup>c‡</sup>

<sup>a</sup> Department of Soil and Water Engg., JNKVV, Jabalpur, M.P., India.
 <sup>b</sup> ICAR-CSSRI-Regional Research Station, Lucknow, India.
 <sup>c</sup> College of Agricultural Engg, Balaghat, India.

# Authors' contributions

This work was carried out in collaboration among all authors. All authors read and approved the final manuscript.

#### Article Information

DOI: https://doi.org/10.9734/jeai/2024/v46i72583

#### **Open Peer Review History:**

This journal follows the Advanced Open Peer Review policy. Identity of the Reviewers, Editor(s) and additional Reviewers, peer review comments, different versions of the manuscript, comments of the editors, etc are available here: https://www.sdiarticle5.com/review-history/117795

**Original Research Article** 

Received: 02/04/2024 Accepted: 06/06/2024 Published: 13/06/2024

++ Ph.D. Research Scholar;

*Cite as:* Tabish, Mohd, A.K. Bajpai, Chhedi Lal Verma, S.K. Pyasi, R.B. Singh, and G.D. Deshmukh. 2024. "In-Situ Measurement of Unsaturated Hydraulic Conductivity Function by Point Source Field Dripper Method Using Newly Developed Micro Irrigation Simulator for Wheat Field". Journal of Experimental Agriculture International 46 (7):284-91. https://doi.org/10.9734/jeai/2024/v46i72583.

<sup>#</sup> Professor;

<sup>&</sup>lt;sup>†</sup> Senior Scientist & Ex. Professor;

<sup>&</sup>lt;sup>‡</sup> Associate professor;

<sup>\*</sup>Corresponding author: E-mail: tabish07btag@gmail.com;

# ABSTRACT

Unsaturated hydraulic conductivity function (K<sub>h</sub>) is an important soil parameter stating water transmission characteristics within the soil mass. It is essentially required in designing of drip irrigation systems. There are many laboratory and in-situ measurement techniques available for the measurement of K<sub>h</sub>. These methods have associated limitations. Soil particle distribution curve had been also used for  $K_h$  estimation which is laborious and associated with own limitations. A point source field dripper model (PSFDM) using Wooding [1] theory was first time used by Shani et al. [2] for Kh measurement in the field. Experimental set up used earlier had great limitations of controlling dripper discharge by maintaining appropriate pressure in drip line. Hence an experimental set up (micro-irrigation simulator) was developed for in-situ measurement of Kh which simulates real field drip conditions. Experiments was conducted to measure steady state saturated fronts against 2.02, 4.04, 7.56 and 8.31 lph dripper discharges maintaining one atmospheric pressure in drip line in recently harvested wheat field. Inverse saturated radii (r<sup>-1</sup>) were plotted against water flux density q (cm hr<sup>-1</sup>). Slope and intercept of the plotted line was worked out and  $K_s$  and  $\alpha$  were calculated using steady state PSFD theory. K<sub>s</sub> value was calculated as 50.03 cm/day and  $\alpha$  as 0.1048 cm<sup>-1</sup> using PSFD model of Shani et al. [2] and 60.00 cm/day and 0.0984 cm-1 using PSFD model of Warrick [3]. Ks value measured by using inverse auger hole method was 8.694 cm/day and by infiltrometer test 19.13 cm/day. The PSFDM is relatively new method and is useful for measuring  $K_h$ of tilled zone.  $K_h$  values are much higher than the values of  $K_h$  of untilled soil at deeper depths due to compaction. The developed experimental set up has great compatibility with PSFD theory.

Keywords: Field dripper; sodic soil; unsaturated hydraulic conductivity; saturated front.

# **1. INTRODUCTION**

Hydrologic processes on soils are governed by unsaturated hvdraulic conductivity (K<sub>θ</sub>). Knowledge of K<sub>0</sub> enhances our understanding of water quantity and quality, the atmosphereterrestrial relationship, nutrient cycling, soil erosion, and natural disasters like flooding and landslides. The K<sub>0</sub> is highly nonlinear as function of soil moisture content. Richards [4] Gardner [5] van Genuchten [6] Brooks and Corey [7] Clapp and Hornberger [8] Fredlund et al. [9] Singh and Verma [10] and Saxena [11] proposed different functions of K<sub>0</sub>. Volumetric moisture content of the soil can be also expressed in terms of soil moisture suction hence K<sub>0</sub> can be expressed as  $K_h.$  Field methods for the measurement of  $K_\theta$  or K<sub>h</sub> take a lot of labour and time. They also require a lot of water covering only a tiny volume of soil. Phillip [12] and Elrick and Reynolds [13] reported that Guelph permeameter a bore hole method for in-situ measurements of Kh is unreliable and mav result in physically unattainable values for soil parameters. Using Wooding's [1] notion of the field dripper. Shani et al. [2] developed a protocol for the measurement of Gardener's Kh function. Singh [14] used steady-state theory of a buried point source and proposed a model for estimation of subsurface K<sub>h</sub> function of the soil.

Singh et al. [15] proposed a model for estimating  $K_h$  function using hemispherical water flow

geometry on soil surface. Recently, Ojha et al. [16] proposed use of extrapolated saturated front radii estimates for the in-situ measurement of  $K_h$  with higher accuracy. Approximate solution of Warrick [17] for calculating saturated width of progressing front under the line source field dripper was used for the estimation of  $K_h$  function [18]. Gardner [5] proposed an exponential  $K_h$  function for practical range of unsaturated soil moisture regime.  $K_h$  and associated soil moisture suction can be written as below.

$$K_{h} = K_{s} \exp \left( \alpha h \right)$$
 (1)

$$K_{(h)} = K_{s} \exp\left(\frac{h}{\lambda_{c}}\right)$$
(2)

where,

 $K_s$  = saturated hydraulic conductivity of soil (LT^-1)  $\alpha$  =1/ $\lambda_c$  [L^-1]

 $\lambda_c$  = scaling parameter [L]

 $\alpha$  is a relative measure of capillarity over gravity and inherent property of the soil.

When soil is completely dried h=- $\infty$  and K<sub>h</sub> becomes zero and when soil is saturated h=0, K<sub>h</sub> reduces to K<sub>s</sub>. It takes a lot of time and effort to estimate K<sub>s</sub> and  $\lambda_c$  or  $\alpha$  in the laboratory using conventional pressure plate apparatus because many samples are required for an accurate and representative estimate. The saturated wetted front radii produced against various dripper

discharge rates must be measured in order to use the point source field dripper method developed by Shani et al. [2]. They used the Wooding [1] theory of water front advance against a circular pool source. A constant-size circular water pond with a radius of  $r_s$  (saturated water pond radius, L) is produced at the point of discharge from a point-source field dripper for a given discharge and can be written below.

$$q = \frac{Q}{\pi r_s^2} = K_s \left( 1 + \frac{4\lambda_c}{\pi r_s} \right), \frac{r_s}{\lambda_c} \le 10$$
(3)

where,

Q = volume of water discharged by point source field dripper per unit time (L<sup>3</sup> T<sup>-1</sup>)

An approximate solution was also given by Warrick [19] for steady state saturated front under point source field dripper as below.

$$q = 0.836K_s + \left(\frac{1}{\alpha}\right) \cdot \frac{1}{r_s}$$
(4)

Experimental set up earlier used have chances of fluctuations of dripper discharges under low head conditions prevalent in the water supply tank. Installation of complete drip system for insitu measurement of K<sub>h</sub> is neither advisable nor feasible. Any bend, turn or shrinkage in the plastic tube carrying water from supply tank to field dripper could affect dripper discharges adversely during the experiments resulting to huge error while calculation. To take care of any fluctuations in dripper discharges due to pressure fluctuations in water supply a new high pressure responsive micro irrigation need to be developed for precise measurement of Kh. The system should have similar pressure range as that of normal drip irrigation system operating in the field. A point source field dripper system operated with micro-irrigation simulator is used in the present study for in-situ measurement of Kh. Ks value measured by other methods were compared with the value obtained by PSFDM.

#### 2. MATERIALS AND METHODS

#### 2.1 Micro Irrigation Simulator

A micro-irrigation simulator was developed with the provision of increasing, decreasing or maintaining water pressure in the drip pipe line. There was pressure gauge to monitor pressure inside the chamber continuously. Water vessel has an airtight lid for closing the vessel. Filtered water is filled inside the vessel and closed with airtight lid. Pressure of the water vessel can be increased or decreased as and when required. A water outlet provided at the bottom of water vessel was connected with manifold for distributing water in one or more drip or pipe lines for simultaneous observations. A drip lateral of 11 mm diameter was connected to the manifold keeping outer outlet closed. The end of drip line was plugged off. Four drippers having discharge rate of 2.02, 4.04, 7.56, and 8.31 litres per hr were fixed on drip lateral at 0.50 m interval.

#### 2.2 Experimental Site

Experiments were conducted at ICAR CSSRI-Regional Research Station, Lucknow. The site is located at 26° 48'13'' N and 80°  $55'\,25''$  E above 124 m above mean sea level. The climate of the area is semi-arid, subtropical and monsoonic receiving an average annual rainfall of 817 mm. Maximum rainfall is received between 23 to 40 standard weeks (June-October) amounting to 741 mm, which is 91% of the total annual rainfall. The remaining 9% rainfall is received between 41 to 19 standard weeks (November-May). The average annual evaporation is 1580 mm. During the rainy seasons between 23-40 weeks (mid-June-Oct) evaporation rate gradually decreases following rains. Further, up to 52 weeks (December), evaporation decreases the gradually due to low temperature. The period from 23-40 weeks (mid-June-mid October) remains is water surplus. The remaining period between 1-22 and 41-52 weeks remains in water deficit due in lower rains and higher evaporation rate. Mean maximum temperature of 39°C in the month of May and mean minimum temperature of 7.1°C in the mouth of January indicate a seasonal climate. Mean annual temperature and the mean winter soil temperature were 31°C and 18°C respectively. Thus, the temperature regime is hypothermic. The moisture regime of the soil is mainly ustic.

#### 2.3 Inverse Auger Hole Method

For the measurement of in-situ saturated hydraulic conductivity of upper surface layer inverse auger hole technique was employed [20]. An auger hole of 11.0 cm diameter was made to an average depth 50.5 cm. The hole was saturated for 24 hours by filling water in it intermittently up to the soil surface. Next day water was filled in the hole to the desired level and drop in water level was monitored for the in situ measurement of  $K_s$ . The equation used for making calculation for  $K_s$  is written as under.

$$K_s$$
= 1.15 r tan  $\alpha$  (5)

$$\tan \alpha = \frac{\left[\log_{10}\left(h_0 + \frac{r}{2}\right) - \log_{10}\left(h_t + \frac{r}{2}\right)\right]}{t - t_0}$$
(6)

where,

r= radius of auger hole t= time

#### 2.4 Infiltrometer Test

Cylindrical infiltrometer of 30 cm diameter was driven in to the soil by 10 cm and crack around the cylinder was pressed filled. Water was filled inside the cylinder and drop in water levels was recorded. With the help of drop in water levels against measured time infiltration rates were calculated. Basic infiltration rate (K<sub>s</sub>) was recorded when infiltration rate became almost the constant.

# 2.5 Measurement of Saturated Front Radii and Water Flux Density

For the measurement of in-situ Kh function at the site the land was levelled first to avoid water to flow in one direction. Steady state saturated fronts were created by running the system for 60 minutes in the field un-interrupted in soil of the premise of ICAR Central Soil Salinity Research Institute Regional Research Station, Lucknow. wetted fronts Saturated advances were measured at 1, 6, 16, 30, and 60 minutes. The saturated front moved quickly initially and rate of advance declined with the passage of time. A steady state conditions reached after about 60 minutes of time. Wetted front kept on advancing for long with time. By spotting the existence of a glossy appearance on the soil surface, the saturated front region was clearly distinguished. saturated front diameters Average were calculated for all four dripper discharges for estimation of K<sub>h</sub>.

Water flux densities  $\left(q = \frac{q}{\pi r^2}\right)$  were calculated and plotted against the inverse of saturated front radii radii  $\left(\frac{1}{r_s}\right)$ . A straight line was obtained for which related slopes and intercepts were measured. The slopes and intercepts of the line can be also calculated by using linear regression protocol. In order to calculate saturated hydraulic conductivity (K<sub>s</sub>) and scaling parameter ( $\lambda$ =1/ $\alpha$ ) using following set of equations.

#### a) Shani Model

$$K_s = C \tag{7}$$

$$\alpha = \frac{\left(4K_s\right)}{\pi m} \tag{8}$$

b) Warrick Model

$$K_s = \frac{C}{0.836} \tag{9}$$

$$\alpha = \frac{\left(K_s\right)}{m} \tag{10}$$

Where,

C= intercept of plotted line m = slope of plotted line

The scaling parameter can be computed simply by inverting the value of  $\alpha$ . For comparison, the saturated hydraulic conductivity values were also determined using inverse auger hole method.

#### 3. RESULTS AND DISCUSSION

#### 3.1 Saturated Front Advance

Saturated front diameter against dripper discharges of 2.02, 4.04, 7.56, and 8.31 litres per were measured as 20.17, 31.25, 41.25 and 50.25 cm while wetted front diameters were and 31.0, 44.12, 53.25 and 52.0 cm, respectively in the recently tilled normal soil at Central Soil Salinity Research Institute Regional Research Station Campus, Lucknow. The specific field dripper discharges against observed dripper discharge rates were 6.31, 5.26, 5.65 and 4.19 and cm h<sup>-1</sup>.

Calculation of  $K_S$  and  $\alpha$  by PSFDM

Fig. 1 shows the linear plots between pointsource emitter discharge flux and inverse of observed saturated front radii. The slope of the plotted line was observed as 25.336 and the intercept was 2.0849. The K<sub>s</sub> values obtained by point-source field dripper method (PSFDM) of Shani et al. using Wooding [1] theory based on steady state saturated front diameters was calculated as 50.03 cm/day. The value of  $\alpha$  was calculated as 0.1048 cm<sup>-1</sup>. The K<sub>s</sub> value obtained by Warrick [3] method was 60.00 cm/day and  $\alpha$  as 0.0984 cm<sup>-1</sup>.

# 3.2 Calculation of K<sub>S</sub> by Inverse Auger Hole Method and Infiltrometer Test

The values of  $(h_t+r/2)$  were calculated for against elapsed time and plotted against time. The

plotted values of (h<sub>t</sub>+r/2) against time are shown in Fig. 2. The variation is linear with line slope (tan  $\alpha$ ) of 0.0010. The calculated value of K<sub>s</sub> was 8.694 cm/day. The K<sub>s</sub> value obtained by PSFDM is 5.76 times higher than those obtained from inverse auger hole method. This is quite obvious as the PSFDM measures K<sub>s</sub> value for completely tilled soil while auger hole measures K<sub>s</sub> value for both tilled and untilled soil. The basic infiltration or K<sub>s</sub> of the campus soil was recorded as 19.13 cm/day (Fig. 3).

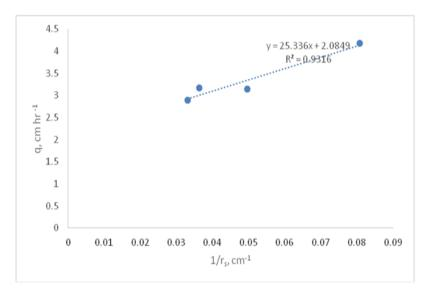


Fig. 1. Variation of flux density with inverse of saturated front radii

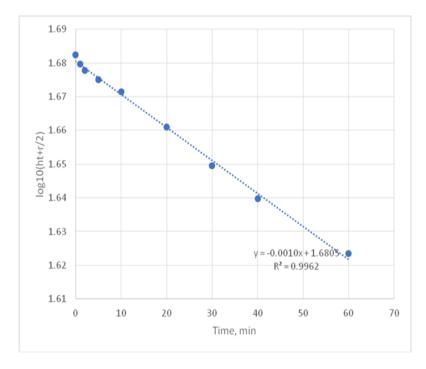


Fig. 2. Variation of log<sub>10</sub> (h<sub>t</sub>+r/2) against elapsed time

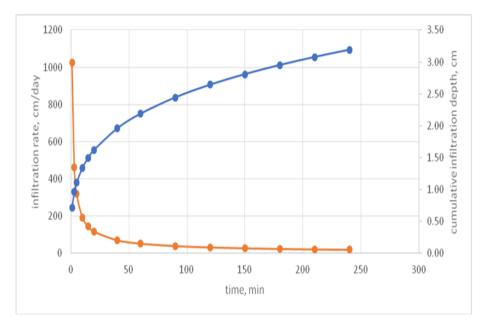


Fig. 3. Measured values of infiltration rate and Ks by infiltrometer test

The measured values of K<sub>s</sub> in ascending order are 8.694, 19.13, 50.03 and 60.00 cm/day by inverse auger hole, infiltrometer, PSFD Method [2] and PSFD Method (Warrick, 1985). respectively. Warrick [3] method resulted the highest values of Ks and marginally lower values a compared to the Shani et al. [2] for the same set of data. It can be seen from these data that the K<sub>s</sub> value of cultivated top soil is much higher sub-stratum saturated than the hydraulic conductivity. Infiltrometer test measure the Ks value of the most impeding soil layer that the soil layer immediately below the tilled soil while inverse auger hole method measure Ks value of deeper soil profile which is untilled and compacted since long. Infiltrometer and inverse auger hole cannot measure any change in plough zone hence changes due to soil reclamation, plowing, inter-culture operation, weeding, irrigation or compaction goes un noticed. PSFD Method has capability to capture changes in soil transmission characteristics of the soil due to any alteration. Newly developed micro-irrigation simulator must be used for in-situ measurement of Kh more precisely compared to the traditional small supply head drip operating system [21-23].

# 4. CONCLUSIONS

Available in-situ and laboratory methods for estimating unsaturated hydraulic conductivity function have serious drawbacks. PSFDM have been used by the researchers for in-situ

measurement of Kh. Low pressure head variation in supply tank results to changes in dripper discharges due to any bend or turn or torsion in the plastic pipe lines. Higher pressure in dripper line would minimize such detrimental discharge variations while experimentation. A microirrigation simulator was developed for coupling PSFD to it for the measurement of K<sub>h</sub> in the field. The set up worked perfectly well in the field. Ks and  $\alpha$  values obtained by PSFD method [2] was 50.03 cm/day and 0.1048 cm<sup>-1</sup>. Warrick [3] model results higher values of Ks and marginally low value of  $\alpha$ . Both the methods are comparable for field applications. Inverse auger hole method resulted K<sub>s</sub> value of 8.694 cm/day while infiltrometer test gave a value of 19.13 cm/day which is quite high compared to the value obtained by inverse auger hole method (subsurface soil profiles). The developed set-up is works perfectly well in the field and hence recommended for every soil laboratory.

#### DISCLAIMER (ARTIFICIAL INTELLIGENCE)

Author(s) hereby declare that NO generative Al technologies such as Large Language Models (ChatGPT, COPILOT, etc) and text-to-image generators have been used during writing or editing of manuscripts.

# **COMPETING INTERESTS**

Authors have declared that no competing interests exist.

# REFERENCES

- 1. Wooding RAA. Steady infiltration from a shallow circular pond. Water Resource. Res. 1968;4(6):1229-1273.
- Shani U, Hanks RJ, Bresler E, Oliveria CAS. Field method for estimating hydraulic conductivity and matric potential water content relations. Soil Science Society of American Journal. 1987;51: 298-302.
- Warrick AW. Point and line infiltration calculation of wetted soil surface. Soil Science Society of American Journal. 1985;49:1581-1584.
- Richards LA. Capillary conduction of liquids through porous mediums. Physics. 1931;1:318-33. (Referred from Philip, 1968).
- 5. Gardner WR. Some steady state solutions of the unsaturated moisture flow equation with application to evaporation from a water table. Soil Science. 1958;85:228-232.
- van Genuchten MT. A closed form equation for predicting the hydraulic conductivity of un-saturated soils, Soil Science Society of American Journal. 1980;44:892–898.
- Brooks RH, Corey AT. Properties of porous media affecting fluid flow. Journal of the Irrigation and Drainage Division ASCE (IR2). 1966;61-88.
- Clapp RB, Hornberger GM. Empirical equations for some soil hydraulic properties. Water Resources Research. 1978;14:601-604.
- Fredlund DG, Xing A, Huang S. Predicting the permeability function for unsaturated soil using the soil water characteristic curve. Canadian Geotechnical Journal. 1994;31:533-546.
- 10. Singh SR, Verma CL. A drag resistance model with an empirical factor for estimating saturated hydraulic conductivity of soils. Proceedings of the Indian National Science Academy. 2010;76: 189-199
- Saxena CK, Gupta SK, Purohit RC, Bhakar SR. Salt water dynamics under point source of drip irrigation. Indian Journal of Agricultural Research. 2015;19:101-113.
- 12. Philip JR. Replay to "comments on steady infiltration for spherical cavities". Soil Science Society of American Journal. 1985;49:788-789.

- Elrick DE, Reynolds WD. Method for analyzing constant head well permeameter data. Soil Science Society of American Journal. 1992;56:320-323.
- Singh SK. In situ determination of unsaturated hydraulic conductivity using subsurface emitter method. Ph D thesis, G.B. Pant University of Agriculture and Technology, Pantnagar, Uttarakhand; 1999.
- Singh HC, Shyam R, Lal C. Estimating soil hydraulic properties using field drippers. J. Indian Soc. Soil Sci. 2001;49 (3):393–399.
- Ojha RP, Verma CL, Denis DM. Estimating unsaturated hydraulic conductivity function of sodic and normal soils using point source field dripper method. Journal of Soil and Water Conservation. 2018;17: 34-40.
- Warrick AW. Point and line infiltration--Calculation of the wetted soil surface, Soil Sci. Soc. Am. J. 1985;49:1581-1583.
- Ojha RP, Verma CL, Denis DM, Arora S. Line-source field dripper for the measurement of in situ unsaturated hydraulic conductivity function. Current Science. 2020;118:1984-1990.
- Warrick AW, Lomen DO, Yates SR. A generalized solution to infiltration, Soil Sci. Soc. Am. Proc. J. 1985;49:34-38.
- 20. Horn JWV. Determination of hydraulic conductivity with the increased auger hole and infiltration method. In Proceedings of the International Drainage Workshop, International Institute of Land Reclamation and Improvement, Wageningen, The Netherlands. 1979;25.
- Saina NK, Mahmood SVM. Determination of Non-Eroding Discharge Based on the Threshold Velocity of Particle Motion and Soil Texture Triangle in Irrigation Furrows. Asian Res. J. Agric. [Internet]. 2022;15(4): 180-9.

[Aeeesson; cited 2024 May 18] Available:https://journalarja.com/index.php/ ARJA/article/view/369

 Phukan R, Sahewalla IP. Impact Assessment of Soil Parameters Affected by Gas Flaring in Tea Garden in Dibrugarh District of Assam, India. Int. J. Plant Soil Sci. [Internet]. 2022;34(11):125-32. [Aeeesson; 2024 May 18]

> Available:https://journalijpss.com/index.ph p/IJPSS/article/view/1743

Tabish et al.; J. Exp. Agric. Int., vol. 46, no. 7, pp. 284-291, 2024; Article no.JEAI.117795

23. Loosvelt L, Pauwels VR, Cornelis WM, De Lannoy GJ, Verhoest NE. Impact of soil hydraulic parameter uncertainty on soil moisture modeling. Water Resources Research. 2011; 47(3).

© Copyright (2024): Author(s). The licensee is the journal publisher. This is an Open Access article distributed under the terms of the Creative Commons Attribution License (http://creativecommons.org/licenses/by/4.0), which permits unrestricted use, distribution, and reproduction in any medium, provided the original work is properly cited.

Peer-review history: The peer review history for this paper can be accessed here: https://www.sdiarticle5.com/review-history/117795